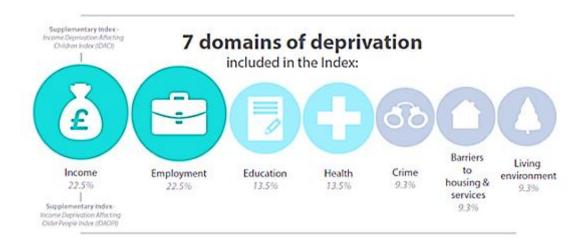


Indices of Deprivation 2015

Prepared by Research & Engagement Team

About





- Measure of deprivation relative to other areas across England
- ☐ 38 indicators, 7 domains, weighted and combined
- ☐ Calculated for every Lower Super Output Area (LSOA)
- ☐ 1 LSOA ≈ 650 households/1,500 residents
- ☐ 105 LSOAs in Colchester
- ☐ IMD ranks LSOAs by *relative* deprivation

Area Context



Average rank			
Tendring	49	_	
Harlow	71	▼	
Basildon	113	=	
Colchester	185	_	
Castle Point	187	▼	
Braintree	197	A	
Epping Forest	199	~	
Maldon	204	=	
Chelmsford	261	A	
Rochford	285	^	
Brentwood	294	~	
Uttlesford	297	=	

Average Rank

National comparison of the average level of deprivation in each authority

Colchester

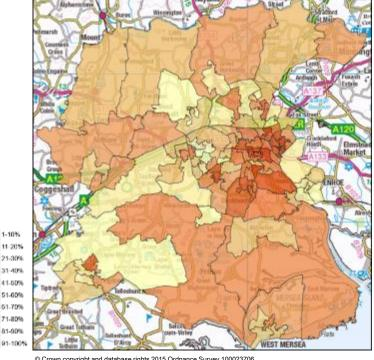
4th in Essex (6th in 2010) 185th nationally (206th in 2010)

Index of Multiple Deprivation

Overall relative measure



1-10% Magnolia Barnhall Harbour	Deprivation Decile	LSOA Name	Ward
Salary Brook South St.Annes Estate St.Anne's New Town North Porest Paxmans New Town Iceni Square Sycamore St.Andrew's Monkwick Speedwell Syeater Approaches North Rayner Road Friday wood Harwich Road Swimpole Central New Town Maypole The Willows Salary Brook North St.Andrew's Butt Road Christ Church Speechurch St.Anne's Bath Road St.Anne's Butt Road St.Anne's	1-10%	Magnolia	St Andrew's
St. Annes Estate 11-20% New Town North Forest Paxmans New Town Iceni Square Sycamore Monkwick Speedwell Syeedwell Eastern Approaches North Chinook Wimpole Central Maypole May		Barnhall	Harbour
11-20% New Town North Forest St Andrew's Paxmans New Town Iceni Square Sycamore Monkwick Speedwell Syeedwell Eastern Approaches North Rayner Road Friday wood Harwich Road Shrub End St Anne's Blackheath Berechurch Chinook Wimpole Central New Town Maypole 31-40% New Town St Andrew's Rayner Road Shrub End Friday wood Berechurch Harwich Road Friday wood Berechurch Chinook Highwoods Wimpole Central New Town Maypole Tiptree 31-40% St Anne's Berechurch Salary Brook North Parsons Heath St Anne's Berechurch Castle East Castle Donyland Woods East Donyland Collingwood Lexden East Ward Australian Estate Winchester Road New Town		Salary Brook South	St Andrew's
Forest St Andrew's Paxmans New Town Iceni Square Shrub End Sycamore St Andrew's Monkwick Berechurch Speedwell Harbour Castle Central Castle Eastern Approaches North Rayner Road Shrub End Friday wood Berechurch Harwich Road St Anne's Blackheath Berechurch Chinook Highwoods Wimpole Central New Town Maypole Tiptree 31-40% Butt Road Christ Church The Willows Berechurch Salary Brook North St Andrew's Parsons Heath St Anne's Berechurch North Berechurch Castle East Castle Donyland Woods East Donyland Collingwood Lexden East Ward St Anne's Australian Estate Winchester Road New Town		St.Annes Estate	St Anne's
Paxmans New Town Iceni Square Shrub End Sycamore St Andrew's Monkwick Berechurch Speedwell Harbour Castle Central Castle Eastern Approaches North Rayner Road Shrub End Friday wood Berechurch Harwich Road St Anne's Blackheath Berechurch Chinook Highwoods Wimpole Central New Town Maypole Tiptree 31-40% Butt Road Christ Church The Willows Berechurch Salary Brook North St Andrew's Parsons Heath St Anne's Berechurch North Berechurch Castle East Castle Donyland Woods East Donyland Collingwood Lexden East Ward St Anne's Australian Estate Berechurch Winchester Road New Town	11-20%	New Town North	New Town
Iceni Square Shrub End Sycamore St Andrew's Monkwick Berechurch Speedwell Harbour Castle Central Castle Eastern Approaches North St Andrew's Rayner Road Shrub End Friday wood Berechurch Harwich Road St Anne's Blackheath Berechurch Chinook Highwoods Wimpole Central New Town Maypole Tiptree 31-40% Butt Road Christ Church The Willows Berechurch Salary Brook North St Andrew's Parsons Heath St Anne's Berechurch North Berechurch Castle East Castle Donyland Woods East Donyland Collingwood Lexden East Ward St Anne's Australian Estate Berechurch Winchester Road New Town		Forest	St Andrew's
Sycamore St Andrew's Monkwick Berechurch Speedwell Harbour Castle Central Castle Eastern Approaches North St Andrew's Rayner Road Shrub End Friday wood Berechurch Harwich Road St Anne's Blackheath Berechurch Chinook Highwoods Wimpole Central New Town Maypole Tiptree 31-40% Butt Road Christ Church The Willows Berechurch Salary Brook North St Andrew's Parsons Heath St Anne's Berechurch North Berechurch Castle East Castle Donyland Woods East Donyland Collingwood Lexden East Ward St Anne's Australian Estate Winchester Road New Town		Paxmans	New Town
Monkwick Speedwell Harbour Castle Central Castle Eastern Approaches North St Andrew's Rayner Road Shrub End Friday wood Berechurch Harwich Road St Anne's Blackheath Berechurch Chinook Highwoods Wimpole Central New Town Maypole Tiptree 31-40% Butt Road Christ Church The Willows Berechurch Salary Brook North St Andrew's Parsons Heath St Anne's Berechurch North Berechurch Castle East Castle Donyland Woods East Donyland Collingwood Lexden East Ward St Anne's Australian Estate Berechurch Winchester Road New Town		Iceni Square	Shrub End
Speedwell Castle Central Castle Eastern Approaches North St Andrew's Rayner Road Shrub End Friday wood Berechurch Harwich Road St Anne's Blackheath Berechurch Chinook Highwoods Wimpole Central New Town Maypole Tiptree 31-40% Butt Road Christ Church The Willows Berechurch Salary Brook North St Andrew's Parsons Heath St Anne's Berechurch North Berechurch Castle East Castle Donyland Woods East Donyland Collingwood Lexden East Ward St Anne's Australian Estate Berechurch Winchester Road New Town		Sycamore	St Andrew's
Castle Central Eastern Approaches North Rayner Road Shrub End Friday wood Berechurch Harwich Road St Anne's Blackheath Berechurch Chinook Wimpole Central Maypole Tiptree 31-40% Butt Road Christ Church The Willows Berechurch Salary Brook North Parsons Heath St Anne's Berechurch Castle East Coastle Donyland Woods East Donyland Collingwood Lexden East Ward Australian Estate Winchester Road Shrub End St Anne's St Anne's St Anne's St Anne's Berechurch St Anne's St Anne's St Anne's		Monkwick	Berechurch
Eastern Approaches North Rayner Road Shrub End Friday wood Berechurch Harwich Road St Anne's Blackheath Berechurch Chinook Highwoods Wimpole Central Maypole Tiptree 31-40% Butt Road Christ Church The Willows Berechurch Salary Brook North Parsons Heath St Andrew's Parsons Heath St Anne's Berechurch Castle East Coastle Donyland Woods East Donyland Collingwood Lexden East Ward Australian Estate Winchester Road New Town		Speedwell	Harbour
Rayner Road Shrub End Friday wood Berechurch Harwich Road St Anne's Blackheath Berechurch Chinook Highwoods Wimpole Central New Town Maypole Tiptree 31-40% Butt Road Christ Church The Willows Berechurch Salary Brook North St Andrew's Parsons Heath St Anne's Berechurch North Berechurch Castle East Castle Donyland Woods East Donyland Collingwood Lexden East Ward St Anne's Australian Estate Berechurch Winchester Road New Town	21-30%	Castle Central	Castle
Friday wood Berechurch Harwich Road St Anne's Blackheath Berechurch Chinook Highwoods Wimpole Central New Town Maypole Tiptree 31-40% Butt Road Christ Church The Willows Berechurch Salary Brook North St Andrew's Parsons Heath St Anne's Berechurch North Berechurch Castle East Castle Donyland Woods East Donyland Collingwood Lexden East Ward St Anne's Australian Estate Berechurch Winchester Road New Town		Eastern Approaches North	St Andrew's
Harwich Road Blackheath Berechurch Chinook Wimpole Central Maypole Tiptree 31-40% Butt Road Christ Church The Willows Berechurch Salary Brook North Parsons Heath Berechurch Castle East Castle Donyland Woods East Donyland Collingwood Lexden East Ward Australian Estate Winchester Road St Anne's Berechurch St Anne's Berechurch St Anne's Berechurch Castle Berechurch St Anne's		Rayner Road	Shrub End
Blackheath Berechurch Chinook Highwoods Wimpole Central New Town Maypole Tiptree 31-40% Butt Road Christ Church The Willows Berechurch Salary Brook North St Andrew's Parsons Heath St Anne's Berechurch North Berechurch Castle East Castle Donyland Woods East Donyland Collingwood Lexden East Ward St Anne's Australian Estate Berechurch Winchester Road New Town		Friday wood	Berechurch
Chinook Highwoods Wimpole Central New Town Maypole Tiptree 31-40% Butt Road Christ Church The Willows Berechurch Salary Brook North St Andrew's Parsons Heath St Anne's Berechurch North Berechurch Castle East Castle Donyland Woods East Donyland Collingwood Lexden East Ward St Anne's Australian Estate Berechurch Winchester Road New Town		Harwich Road	St Anne's
Wimpole Central Maypole Tiptree 31-40% Butt Road Christ Church The Willows Berechurch Salary Brook North Parsons Heath St Andrew's Berechurch North Castle East Castle Donyland Woods East Donyland Collingwood Lexden East Ward Australian Estate Winchester Road New Town		Blackheath	Berechurch
Maypole Tiptree 31-40% Butt Road Christ Church The Willows Berechurch Salary Brook North Parsons Heath St Andrew's Berechurch North Berechurch Castle East Castle Donyland Woods East Donyland Collingwood Lexden East Ward St Anne's Australian Estate Berechurch Winchester Road New Town		Chinook	Highwoods
Butt Road Christ Church The Willows Berechurch Salary Brook North St Andrew's Parsons Heath St Anne's Berechurch North Berechurch Castle East Castle Donyland Woods East Donyland Collingwood Lexden East Ward St Anne's Australian Estate Berechurch Winchester Road New Town		Wimpole Central	New Town
The Willows Salary Brook North Parsons Heath Berechurch St Andrew's Parsons Heath St Anne's Berechurch Castle East Donyland Woods Collingwood Collingwood East Ward Australian Estate Winchester Road St Andrew's Berechurch New Town		Maypole	Tiptree
Salary Brook North Parsons Heath St Anne's Berechurch North Berechurch Castle East Donyland Woods East Donyland Collingwood Lexden East Ward Australian Estate Winchester Road St Andrew's St Anne's Berechurch	31-40%	Butt Road	Christ Church
Parsons Heath St Anne's Berechurch North Berechurch Castle East Castle Donyland Woods East Donyland Collingwood Lexden East Ward St Anne's Australian Estate Berechurch Winchester Road New Town		The Willows	Berechurch
Berechurch North Castle East Castle Donyland Woods East Donyland Collingwood Lexden East Ward Australian Estate Winchester Road Berechurch New Town		Salary Brook North	St Andrew's
Castle East Castle Donyland Woods East Donyland Collingwood Lexden East Ward St Anne's Australian Estate Berechurch Winchester Road New Town		Parsons Heath	St Anne's
Donyland Woods East Donyland Collingwood Lexden East Ward St Anne's Australian Estate Berechurch Winchester Road New Town		Berechurch North	Berechurch
Collingwood Lexden East Ward St Anne's Australian Estate Berechurch Winchester Road New Town		Castle East	Castle
East Ward St Anne's Australian Estate Berechurch Winchester Road New Town		Donyland Woods	East Donyland
Australian Estate Berechurch Winchester Road New Town		Collingwood	Lexden
Winchester Road New Town		East Ward	St Anne's
The state of the s		Australian Estate	Berechurch
Highwoods East Highwoods		Winchester Road	New Town
		Highwoods East	Highwoods



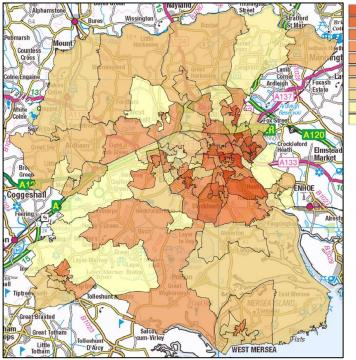
© Crown copyright and database rights 2015 Ordnance Survey 100023706

Number of LSOAs in top 40% of most deprived in	Number of LSOAs in the 10% most
England	deprived in England
32	4
(22 in 2010)	(2 in 2010)

1. Income Deprivation

Low income





© Crown copyright and database rights 2015 Ordnance Survey 100023706

Number of LSOAs in top	Number of LSOAs in
40% of most deprived in	the 10% most deprived
England	in England
31	4

31	4
(28 in 2010)	(1 in 2010)

Out of work

11-20% 21-30%

31-40% 41-50% 51-60%

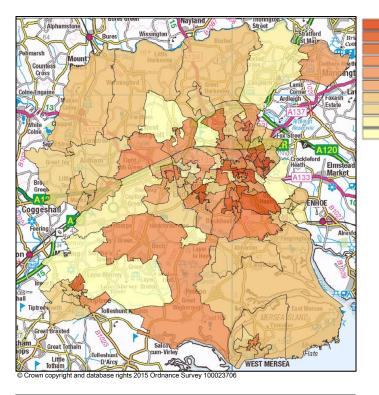
71-80% 81-90% 91-100% In work but low earnings

Deprivation Decile	LSOA Name	Ward
	St.Annes Estate	St Anne's
1-10%	Magnolia	St Andrew's
	Barnhall	Harbour
	Salary Brook South	St Andrew's
	Paxmans	New Town
	Iceni Square	Shrub End
	Speedwell	Harbour
11-20%	Monkwick	Berechurch
	Forest	St Andrew's
	New Town North	New Town
	Sycamore	St Andrew's
	Chinook	Highwoods

2. Employment Deprivation

Areas involuntarily excluded from labour market





Number of LSOAs in top 40% of most deprived in England in England 30 1

20	4
30	1
(27 in 2010)	(1 in 2010)

- Unemployment
- Sickness

11-20% 21-30%

31-40% 41-50% 51-60%

61-70% 71-80% 81-90%

91-100%

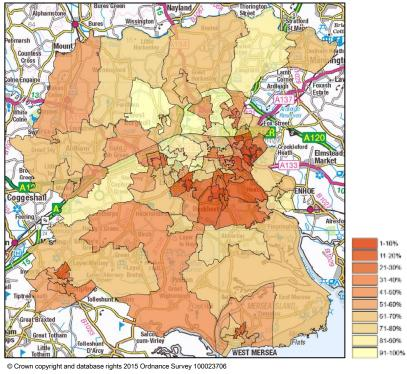
- Disability
- Caring Responsibilities

Employment Decile	LSOA Name	Ward
1-10%	Magnolia	St Andrew's
	Barnhall	Harbour
	St.Annes Estate	St Anne's
	Rayner Road	Shrub End
11-20%	New Town North	New Town
	Forest	St Andrew's
	Salary Brook South	St Andrew's
	Iceni Square	Shrub End
	Speedwell	Harbour
	Monkwick	Berechurch

3. Education, Skills & Training Deprivation

Customer Business Culture

Lack of attainment and skills



Number of LSOAs in top	Number of LSOAs in	
40% of most deprived in the 10% most		
England	deprived in England	
35	7	
(34 in 2010)	(5 in 2010)	

2 subdomains:

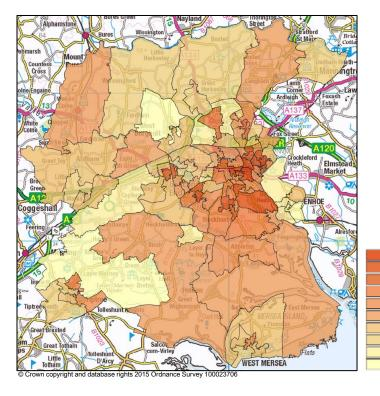
- i. Children and young people
- ii. Adult skills

Deprivation Decile	LSOA Name	Ward
1-10%	Salary Brook South	St Andrew's
	Magnolia	St Andrew's
	St.Annes Estate	St Anne's
	Forest	St Andrew's
	Eastern Approaches North	St Andrew's
	Iceni Square	Shrub End
	Monkwick	Berechurch
11-20%	Sycamore	St Andrew's
	Salary Brook North	St Andrew's
	Maypole	Tiptree
	Barnhall	Harbour
	Speedwell	Harbour
	Friday wood	Berechurch
	Parsons Heath	St Anne's
	Blackheath	Berechurch
	Rayner Road	Shrub End
	Australian Estate	Berechurch

4. Health Deprivation & Disability

Customer Business Culture

Risk of premature death & impairment of quality of life



Number of LSOAs in top
40% of most deprived in
England

30
(15 in 2010)

Number of LSOAs in
the 10% most deprived
in England

1
(1 in 2010)

- Morbidity
- Disability

1-10% 11-20% 21-30% 31-40% 41-50% 51-60% 61-70% 71-80% 81-90% 91-100%

Premature mortality

NB: not predictive indicators of future health deprivation

Deprivation Decile	LSOA Name	Ward
1-10%	Magnolia	St Andrew's
	New Town North	New Town
	Forest	St Andrew's
	St.Annes Estate	St Anne's
	Barnhall	Harbour
11-20%	Iceni Square	Shrub End
	Salary Brook South	St Andrew's
	Monkwick	Berechurch
	East Ward	St Anne's
	Speedwell	Harbour
	Sycamore	St Andrew's
	Paxmans	New Town

5. Crime Deprivation

Personal and material victimisation



Ward

Alphamstone	s Green Nayland	Thorington Street		
64 Bures	Wissington	Stratford St Main	Cotto	
Pebmarsh Mount	Stour Horkesley A134	oxted Dearm D	edham Heath-	
Cross	ingford A Great	anth	Manningtr	
olne Engaine	Horkesley	Corner Ardleigh	Foxash C	
13 Come 15	Total Live Te	A137	Estate	
White Chappel All	E PK	Avdiegh Reselvoir Fox Street	To L	
SW ST LONG THE ST	J. Colina E. S. T.	Pox street.	120	
Great Tey Aldham	Eight Nove	Crockleford Heath	Elmstead:	
Brow	JAN CO	A133	Market	
Green	Copfor E Copfor	ENH	DE 10	
Coggeshall	di een	The state of the s	W Pos	
Feering 5 4	Heckfordbroad Blackhea		Alrestor	
24	Birch Layer	Abberton		
M	Torong la Hay	Man 1 3	<u> </u>	1-10%
Layer-Marne	Layer Hull Dervoir	and the		11-20% 21-30%
The state of	Marney Breton Person	3 3	TO THE REAL PROPERTY.	31-40%
Tiptree	with Wigborough Cont He	East Mersea		41-50% 51-60%
Great Braxted		Tionidus		61-70%
am Great Totham	Salco cum-Virley	C-Extra	and a series	71-80%
Little D'Arcy	San	WEST MERSEA		81-90% 91-100%
	rights 2015 Ordnance Survey 100023	706		

Castle Central Castle Castle East Castle New Town North Butt Road Christ Church Barnhall Harbour 1-10% Paxmans New Town
New Town North Butt Road Christ Church Barnhall Harbour
Butt Road Christ Church Barnhall Harbour
Barnhall Harbour
1-10% Paxmans New Town
Sycamore St Andrew's
Wimpole Central New Town
New Town Garrison New Town
Harwich Road St Anne's
Riverside Castle
Winchester Road New Town
The Willows Berechurch
Blackheath Berechurch
Salary Brook South St Andrew's
11-20% Magnolia St Andrew's
Forest St Andrew's
Donyland Woods East Donyland
Eastern Approaches St Andrew's North
Rayner Road Shrub End
St.Marys Castle

I SOA Name

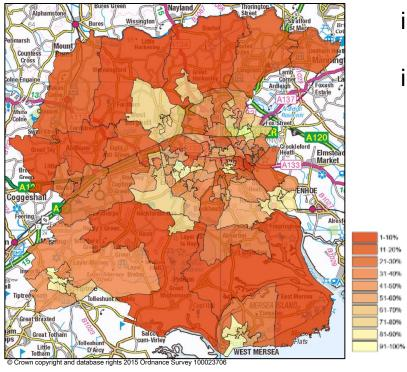
Number of LSOAs in top	Number of LSOAs in the
40% of most deprived in	10% most deprived in
England	England

33	11
(25 in 2010)	(0 in 2010)

6. Barriers to housing and services



Physical & financial accessibility of housing and local services



Number of LSOAs in top
40% of most deprived in
England

45
6
(44 in 2010)

Number of LSOAs in the
10% most deprived in
England
6
(7 in 2010)

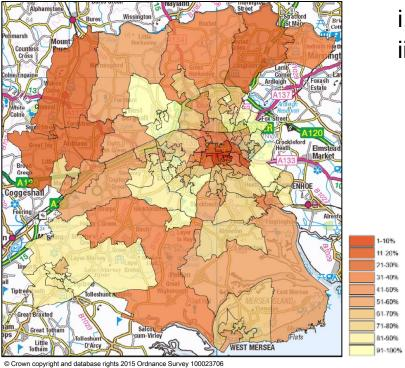
- i. Geographical barriers (i.e. physical proximity of services)
- ii. Wider barriers (e.g. affordability, homelessness)

Barriers to Housing and Services Decile	LSOA Name	Ward
1-10%	Eastern Approaches South	St Andrew's
	Pyefleet Majority	Pyefleet
	Birch & Wigborough	Birch and Winstree
	Tey & Aldham	Great Tey
	Boxted & Horkesley	Fordham and Stour
	Stour View	Fordham and Stour

7. Living Environment

Quality of local environment





- i. Indoor (e.g. housing)
- ii. Outdoor (e.g. air quality, road traffic accidents)

Living Environment Decile	LSOA Name	Ward
1-10%	New Town North	New Town
	Wimpole Central	New Town
	New Town Garrison	New Town
11-20%	Winchester Road	New Town
	Castle Central	Castle
	Castle East	Castle

Number of LSOAs in top	Number of LSOAs in the
40% of most deprived in	10% most deprived in
England	England
20	3
(13 in 2010)	(0 in 2010)

Summary



- Cautions:
 - Ranking is RELATIVE
 - Only an indicator
 - Data from 2013; recent changes not incorporated
- Colchester ranks 4th most deprived authority in Essex (▲ since 2010
- Most deprived: Magnolia (St Andrews), St Anne's Estate (St Anne's) and Barnhall (Harbour)
- Least deprived: Bergholt (West Bergholt and Eight Ash Green)

NB: Data is publicly available from DCLG